Proposed Cover of Walkway at Wong Chuk Hang Public Transport Facility 擬建黃竹坑公共運輸設施行人路上蓋

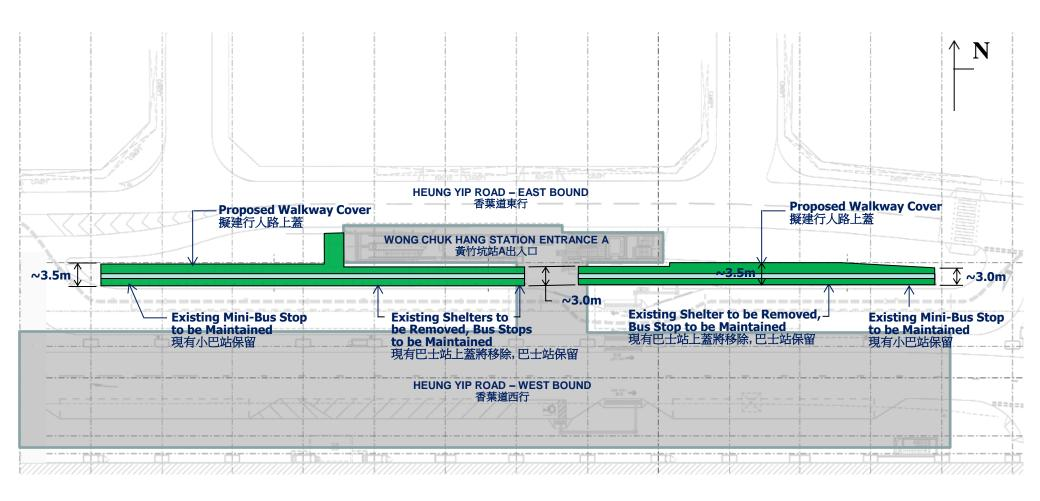
Supplementary Design Information

補充設計資料



Layout Plan of the Proposed Cover of Walkway at WCH PTF

擬建黃竹坑公共運輸設施行人路上蓋平面圖



*The proposed cover design is indicative only which to be reviewed by other depts and subject to final design

**L##ILLE AND BROOK OF THE WILLE BY BROOK OF THE WILL BY BROOK OF THE WILL

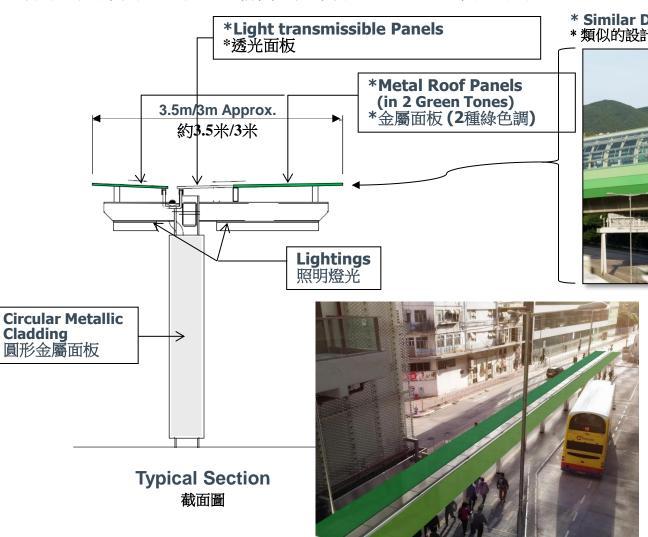
^{*}上蓋設計建議只作參考及需整合其他部門意見以最終設計為準



只供參考

Typical Section of the Proposed Cover of Walkway

擬建黃竹坑公共運輸設施行人路上蓋截面圖



- * Similar Design Theme Adopted in South Island Line (East)
 * 類似的設計主題應用在南港島綫





The proposed cover design is indicative only which to be reviewed by other depts and subject to final design

Reference Photomontage of Proposed Walkway Cover 擬建行人路上蓋參考電腦模擬圖

2018/3/14

For Reference 只供參考

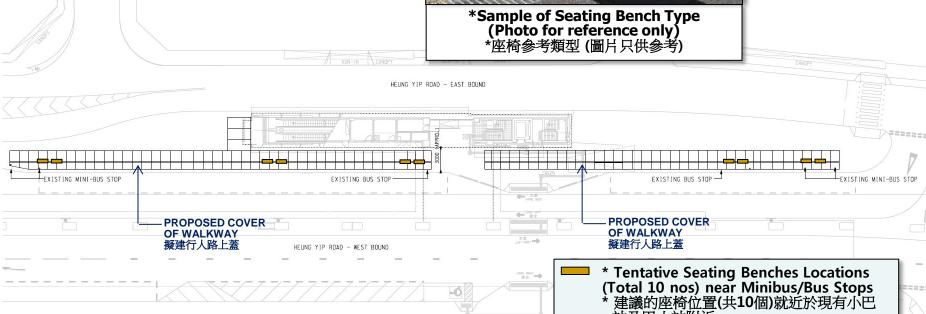
Proposed Seating Benches Arrangement

建議的座椅安排

*Suggested Location - Seating Benches Locate in between Columns

*建議位置 - 座椅位於行人路上蓋支柱之間





*The proposed cover design is indicative only which to be reviewed by other depts and subject to final design

For Reference 只供參考

站及巴士站附近

^{*}上蓋設計建議只作參考及需整合其他部門意見以最終設計為準